

Sustainable Mobility Guide

A guide of sustainable mobility options to and from The Hatchery

> THE HATCHERY | MOBILITY GUIDE Prepared by: Movability | movabilitytx.org



About the Hatchery

Comal St. @ Lady Bird Lake

Situated on the shores of Lady Bird Lake, The Hatchery is located in the heart of the city.

A Hidden Gem in East Austin

Tucked away in a natural enclave, the land is both in the center of everything happening in the city and also free from the commotion and crowds of downtown.



Abundace of Mobility Options

Whether you are driving, riding transit, biking, walking, or scooting, you are minute from all that Austin has to offer.





49 NAVASOTA 30 Multifamily Units

A CONTRACTOR

41 NAVASOTA ST KMFA HQ

1310 LBJ WAY NORTH MARKET OFFICE

150,848 SF Office planned Class A office delivering Fall 2021 Parking: 4:1,000 provided (additional reserve parking available)

1320 ART DILLY DR SENIOR LIVING

Haskell St.

250 New MF Units 250 Refurbished MF Units Retail

Nash Hernandez Senior Dr.

rt Dilly Dr.



SITE PLAN

31 NAVASOTA

27.631 SF Class A delivered July 2020 Parking: 2.5:1,000 provided (additional reserve parking available) Retail

1401 ART DILLY DR WEAVER APARTMENTS

251 Multifamily Units 4,000 SF Retail (additional reserve parking available)

Site Features

Micro-Mobility Hub = Travel Options

Electric Vehicle Charging Stations

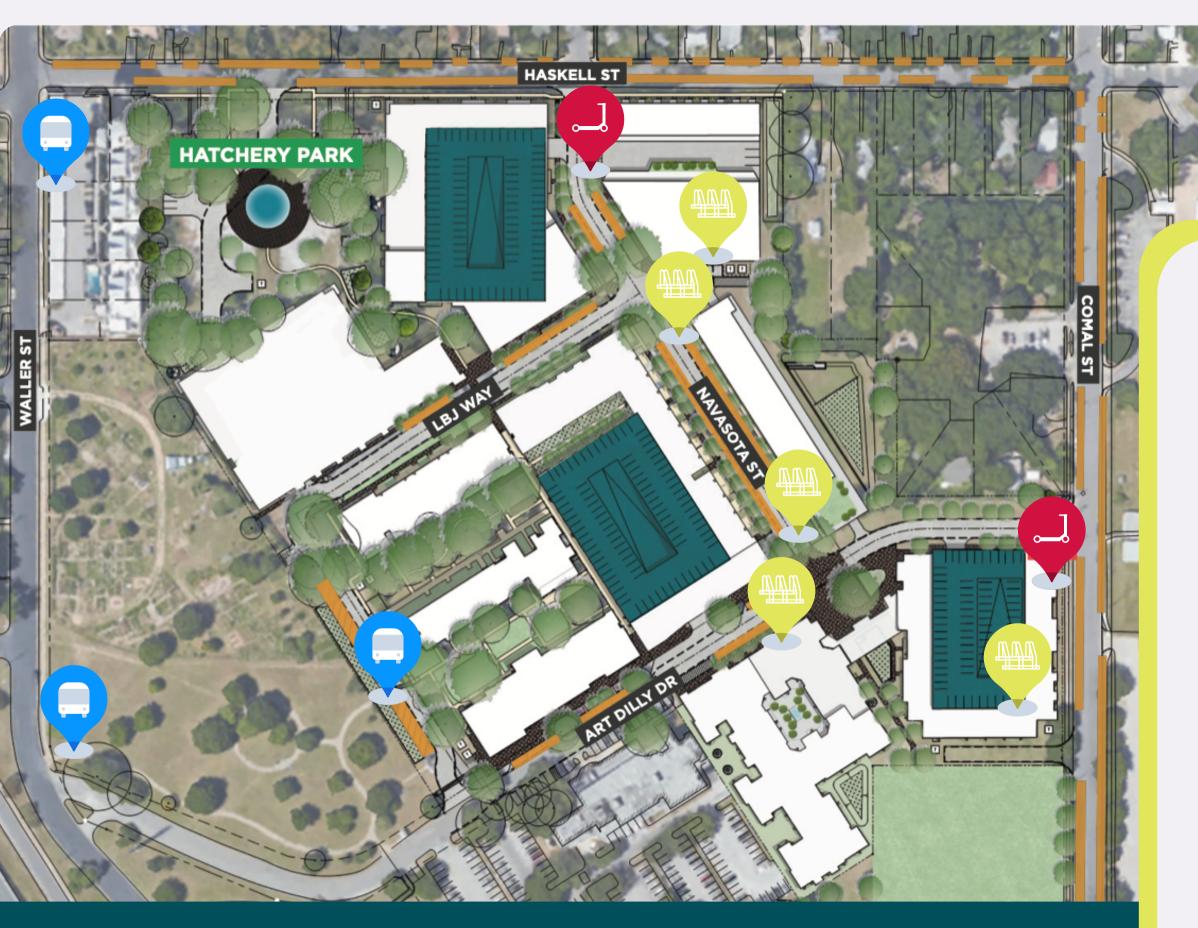
Hatchery Park – On–site Green Space

Lady Bird Lake Hike & Bike Trail Direct Access

THE HATCHERY | MOBILITY GUIDE Prepared by: Movability | movabilitytx.org







THE HATCHERY | MOBILITY GUIDE Prepared by: Movability | movabilitytx.org





Mobility Guide – Overview



Bus Stop

3 bus stops on Capital Metro's 322 Chicon/Cherrywood Route



Bike Rack

5 bike racks with space for over 75 bikes*



Micro-Mobility Hub

2 Designated hubs for dockless mobility options (scooters and bikes)

• some bike spaces are dedicated for Weaver Apartment residents

Take the Active Route

Bike, Walk, or Scoot





THE HATCHERY | MOBILITY GUIDE Prepared by: Movability | movabilitytx.org

Minutes Away from it All – no car required

15-minute Walk

within walking distance of fine dining, coffee shops, and retail shops





Royal Blue Grocery (Rainey St.) 13-minute walk **CapMetro Rail Station** (Plaza Saltillo) 15-minute walk

15-minute Bike/Scooter Ride

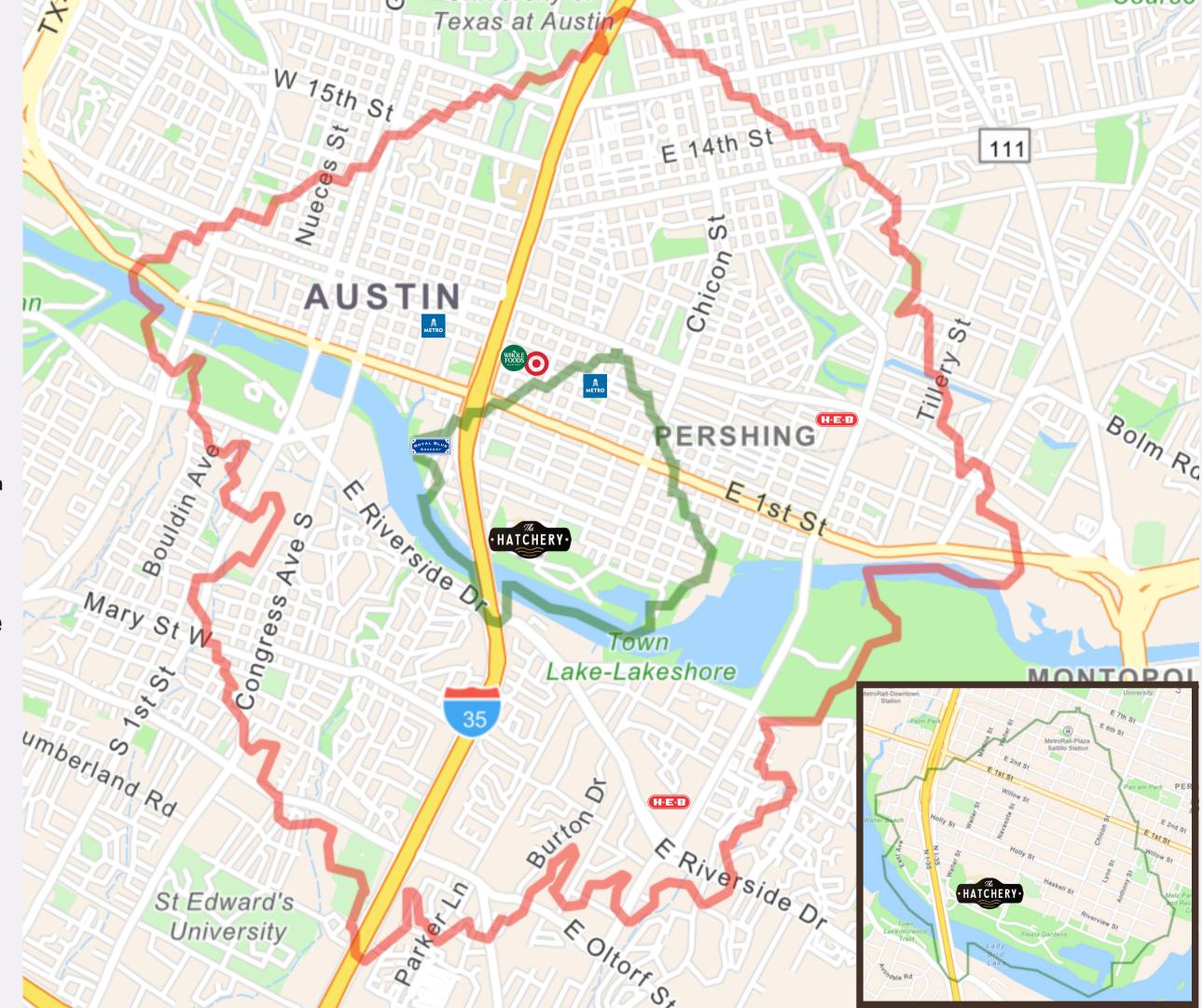
within bike/scooter distance of all of downtown, South Congress, and East Austin



H-E-B (East 7th St.) 9-minute bike/scooter H-E-B Plus (East Riverside Dr.) 12-minute bike/scooter



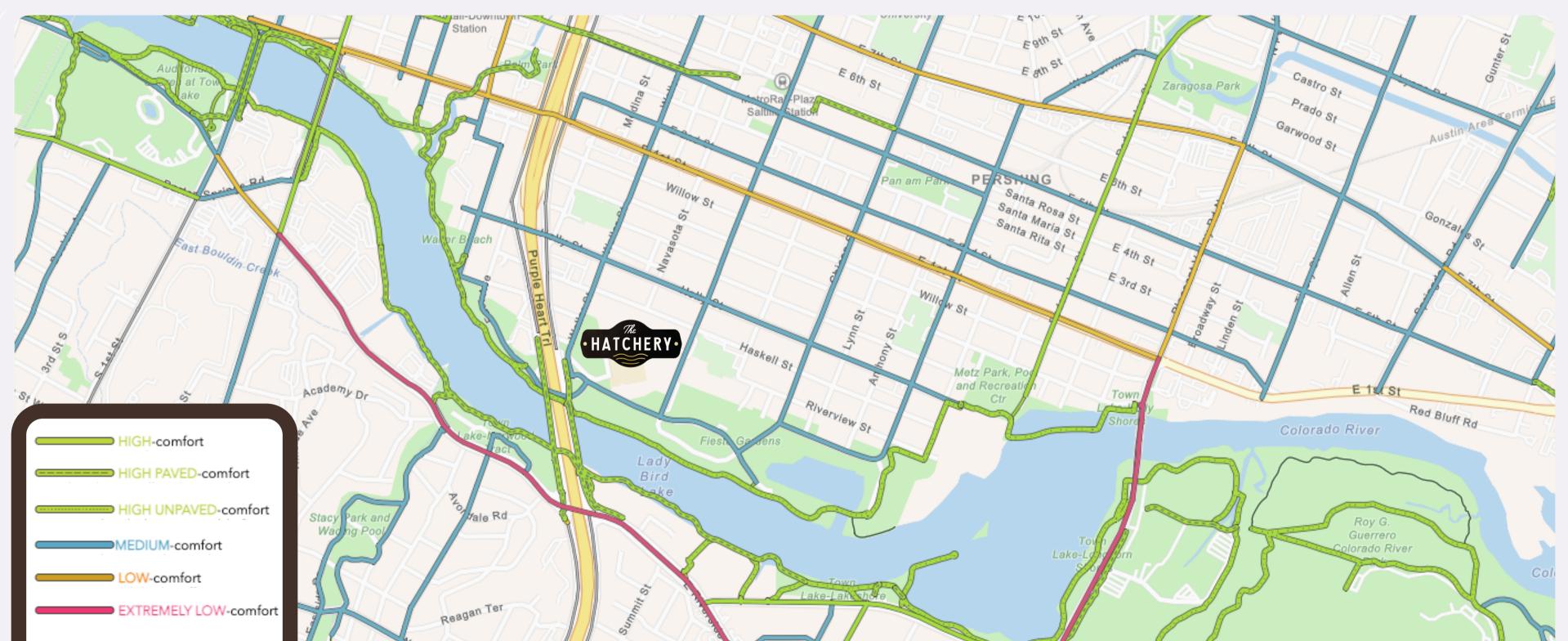
Whole Foods Market & Target (East 5th St.) 4-minute bike/scooter



Well Connected to Bike Routes and Trails

Connection to Routes

The Hatchery is surrounded by comfortable biking routes that will quickly connect travelers to the best of the City's amenities.



Connected to Trails

The Hatchery has direct access to the Lady Bird Lake Hike & Bike trail – a 10– mile trail that provides a central Austin travel option free from the stresses of on-road vehicles.

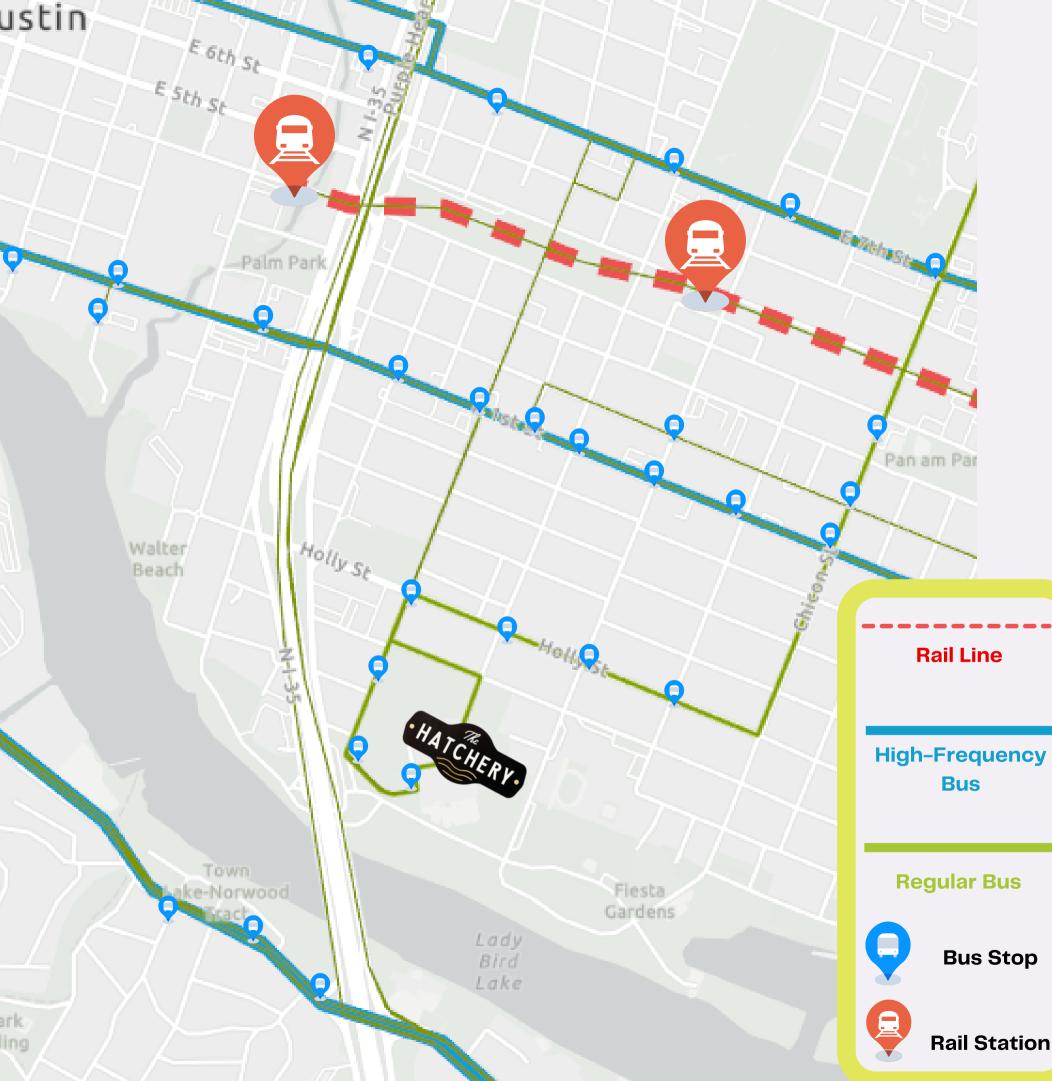


THE HATCHERY | MOBILITY GUIDE Prepared by: Movability | movabilitytx.org



Trave Transit

Easy connections to explore the city far and wide



Whether it's **Bus or Rail** The Hatchery has it all

Within walking distance of the Plaza Saltillo Rail station that travels from downtown Austin to the city of Leander, including stops at the Domain and Lakeline.

This on-site bus route connects The Hatchery to the Hancock neighborhood in central Austin.

Additional Bus Routes in Walking Distance



Nearby Rail Station (1-mile away)

Direct Access to the 322 Bus Route

• 17 Bus – Cesar Chavez (0.7–miles away)

• 4 Bus – 7th St. (1.1–miles away)



Ongoing Support for Nobility Options



It is critical for tenants to support mobility options at The Hatchery as this can:

- increase awareness and adoption of sustainable mobility options
- increase local economic, health, safety, and environmental outcomes
- establish a culture that is not reliant on personal vehicle travel





Recommendations for Ongoing Support

Bike Friendly Site

Look to be bike friendly through advocacy, encouragement, and consideration of bike friendly policies.

Wayfinding

Help travelers find mobility options/amenities through signage and wayfinding that guides them to their options.

Promotions and Events

Promote options by hosting or joining mobility events and working with transportation providers to offer discounts and promotions.

THE HATCHERY | MOBILITY GUIDE Prepared by: Movability | movabilitytx.org

Parking Demand Management

Manage demand for parking by charging hourly/daily rates and discounting shared mobility parking like carpools or vanpools.



Vehicle Sharing

Whether it's a full-size vehicle or a moped, vehicle sharing helps people feel more comfortable not driving or owning a personal vehicle.

Join Movability

Movability can help you with all of this and more! Contact us to learn more.

About Movability



Who Are We?

Movability is a nonprofit transportation management association (TMA) in Austin TX, solely dedicated to working to improve the region through mobility options that save time and money.

What Do We Do?

- We help members implement mobility strategies that:
 - reduce traffic congestion
 - reduce parking constraints
 - improve recruitment/retention
 - increase cost savings and
 - promote local stewardship.

OUR SERVICES

MOBILITY PLANNING

Build or improve a customized mobility program

PROMOTIONS AND DEALS

Exclusive offers for Movability members

NETWORKING AND EVENTS


Meet with other leaders and transportation providers

LEADERSHIP AND RECOGNITION

Opportunities for local and national recognition



Contact Us



We love to talk about all things mobility.

> Website Movabilitytx.org

Email Address info@movabilitytx.org

Phone Number 737-204-7643

Address 501 Congress Ave. Ste. 150, Austin TX. 78701

The Hatchery – Mobility Guide

This guide was provide by Movability at the request of Southwest Strategy Group as part of the 2020 Mayor's Mobility Challenge.

Contact Movability for more details.









